

Highway No.	Place	Mileage
1	St. Andrew's Locks	4
2	Port Cartier	2
3	St. Anne des Chenes	19
4	St. Anne des Chenes	20
5	St. Anne des Chenes	24
6	St. Anne des Chenes	27
7	St. Anne des Chenes	27
8	St. Anne des Chenes	27
9	St. Anne des Chenes	27
10	St. Anne des Chenes	27
11	St. Anne des Chenes	27
12	St. Anne des Chenes	27
13	St. Anne des Chenes	27
14	St. Anne des Chenes	27
15	St. Anne des Chenes	27
16	St. Anne des Chenes	27
17	St. Anne des Chenes	27
18	St. Anne des Chenes	27
19	St. Anne des Chenes	27
20	St. Anne des Chenes	27
21	St. Anne des Chenes	27
22	St. Anne des Chenes	27
23	St. Anne des Chenes	27
24	St. Anne des Chenes	27
25	St. Anne des Chenes	27
26	St. Anne des Chenes	27
27	St. Anne des Chenes	27
28	St. Anne des Chenes	27
29	St. Anne des Chenes	27
30	St. Anne des Chenes	27
31	St. Anne des Chenes	27
32	St. Anne des Chenes	27
33	St. Anne des Chenes	27
34	St. Anne des Chenes	27
35	St. Anne des Chenes	27
36	St. Anne des Chenes	27
37	St. Anne des Chenes	27
38	St. Anne des Chenes	27
39	St. Anne des Chenes	27
40	St. Anne des Chenes	27
41	St. Anne des Chenes	27
42	St. Anne des Chenes	27
43	St. Anne des Chenes	27
44	St. Anne des Chenes	27
45	St. Anne des Chenes	27

Provincial Trunk Highways

(A) Lower Fort Garry. The only stone fort of the early fur trade intact in Canada. Also the site where No. 1 treaty was made between the Crown and the Chippewa and Swampy Cree Indians on August 3, 1871, whereby those tribes surrendered all their rights to the lands comprised within the boundaries of Manitoba as then existing. (P.T.H. No. 9.)

(B) Forts Rouge, Garry and Gibraltar, in the City of Winnipeg. Tablet affixed to the gateway of Old Fort Garry in the park near the corner of Main and Broadway, to mark the sites of Fort Rouge established in 1738, Fort Gibraltar in 1804, old Fort Garry in 1821 and new Fort Garry 1836-1839.

(C) Fort Douglas near the C.P.R. Station in Winnipeg commemorates the site of Old Fort Douens, the headquarters of the first British Settlement west of the Great Lakes under Captain Miles MacDonnell in 1812.

(D) Battle of Seven Oaks in 1816 between the Lord Selkirk Settlers and Hudson Bay traders on one side and the traders of the North West Company on the other. (P.T.H. No. 1.E.)

(E) Dominion Lands Survey System near Headingly. Cairn and tablet mark the site where the first monument on the Dominion Lands Survey was placed on July 10, 1871. Here was commenced the survey forming the basis of land tenure in the Western Provinces. (P.T.H. No. 1.)

(F) Fort La Reine. Cairn in Portage la Prairie, to mark the site of the fort built in October, 1738, by La Vérendrye, from which he carried on his explorations. (P.T.H. No. 1.)

(G) Cairn erected in the town of Wawanesa on the banks of the Souris River to commemorate events associated with early fur trading posts and forts built between 1781-1824 from which ran the fur trade routes to the Mandan country and which was headquarters of David Thompson, explorer and geographer from 1797-1798. (P.T.H. No. 2.)

(H) Fort Prince of Wales, Churchill, the most northerly fortress on the American continent; built by the Hudson's Bay Company, 1733 to 1747.

(I) Fort Churchill, opposite Fort Prince of Wales, discovered by the Danish Expedition under Jens Munk in 1619. In 1689 the Hudson's Bay Company built the first Fort Churchill, destroyed by fire, and rebuilt in 1717.

(J) The Barrier. Emissaries of William McDougall, appointed first Lieutenant Governor refused entry to Manitoba at this point 1870. At St. Norbert Village (P.T.H. No. 14.)

(K) Fort Maurepas. On Winnipeg River. Founded by sons of La Vérendrye, 1734.

(L) Fort Ellice on Assiniboine River near junction with Qu'Appelle River. Established by Hudson's Bay Company shortly after 1821.

(M) Brandon House, old Hudson's Bay trading post.

(N) Pilot Mound, site of mounds of the prehistoric mound builders on eastern slope of Pilot Mound. (P.T.H. No. 3.)

(O) Prehistoric mounds in sections 10, 15 and 21, township 2, range 27 west. (P.T.H. No. 22.)

(P) The Narrows. The name Manitoba is derived from the Cree words Manitou, meaning "The Great Spirit" and Wapah or Wah-paw, meaning "Narrow Waters", which names were applied by the Indians to "The Narrows" on stormy days, a sound, which they believed to be the voice of the spirit, is made by the waves dashing pebbles against the beach at "Manitoba's" Island in the strait.

(Q) Roseau Route. The war road of the Sioux leading to the Lake of the Woods. The earliest route to the West. First used in 1733 by the French. LaJemmeray, in 1736, was buried near the mouth of the Roseau. (P.T.H. No. 14.)


(R) Old West Fort Fur Company's trading post of Fort Montaigne de la Bosse. (P.T.H. No. 1.)

(S) Cairn in International Peace Garden, dedicated July 14, 1932.


(T) Monument to commemorate the Sieur de LaVérendrye that heroic explorer, who in 1738, was the first known white man to discover the territory comprising the present Southern Manitoba, in La Vérendrye Park, The Pas, St. Boniface.

(U) Norway House. Hudson's Bay Company Post, constructed in 1826.

(V) The Pas. Cairn in Devon Park, in memory of Henry Kelsey, Hudson's Bay Company fur trader and explorer, 1691.




Legislative Building - Winnipeg



Legislative Building - Winnipeg



Legislative Building - Winnipeg



Legislative Building - Winnipeg

Highway No.	Place	Mileage
1	St. Andrew's Locks	4
2	Port Cartier	2
3	St. Anne des Chenes	19
4	St. Anne des Chenes	20
5	St. Anne des Chenes	24
6	St. Anne des Chenes	27
7	St. Anne des Chenes	27
8	St. Anne des Chenes	27
9	St. Anne des Chenes	27
10	St. Anne des Chenes	27
11	St. Anne des Chenes	27
12	St. Anne des Chenes	27
13	St. Anne des Chenes	27
14	St. Anne des Chenes	27
15	St. Anne des Chenes	27
16	St. Anne des Chenes	27
17	St. Anne des Chenes	27
18	St. Anne des Chenes	27
19	St. Anne des Chenes	27
20	St. Anne des Chenes	27
21	St. Anne des Chenes	27
22	St. Anne des Chenes	27
23	St. Anne des Chenes	27
24	St. Anne des Chenes	27
25	St. Anne des Chenes	27
26	St. Anne des Chenes	27
27	St. Anne des Chenes	27
28	St. Anne des Chenes	27
29	St. Anne des Chenes	27
30	St. Anne des Chenes	27
31	St. Anne des Chenes	27
32	St. Anne des Chenes	27
33	St. Anne des Chenes	27
34	St. Anne des Chenes	27
35	St. Anne des Chenes	27
36	St. Anne des Chenes	27
37	St. Anne des Chenes	27
38	St. Anne des Chenes	27
39	St. Anne des Chenes	27
40	St. Anne des Chenes	27
41	St. Anne des Chenes	27
42	St. Anne des Chenes	27
43	St. Anne des Chenes	27
44	St. Anne des Chenes	27
45	St. Anne des Chenes	27

Provincial Trunk Highways

(A) Lower Fort Garry. The only stone fort of the early fur trade intact in Canada. Also the site where No. 1 treaty was made between the Crown and the Chippewa and Swampy Cree Indians on August 3, 1871, whereby those tribes surrendered all their rights to the lands comprised within the boundaries of Manitoba as then existing. (P.T.H. No. 9.)

(B) Forts Rouge, Garry and Gibraltar, in the City of Winnipeg. Tablet affixed to the gateway of Old Fort Garry in the park near the corner of Main and Broadway, to mark the sites of Fort Rouge established in 1738, Fort Gibraltar in 1804, old Fort Garry in 1821 and new Fort Garry 1836-1839.

(C) Fort Douglas near the C.P.R. Station in Winnipeg commemorates the site of Old Fort Douens, the headquarters of the first British Settlement west of the Great Lakes under Captain Miles MacDonnell in 1812.

(D) Battle of Seven Oaks in 1816 between the Lord Selkirk Settlers and Hudson Bay traders on one side and the traders of the North West Company on the other. (P.T.H. No. 1.E.)

(E) Dominion Lands Survey System near Headingly. Cairn and tablet mark the site where the first monument on the Dominion Lands Survey was placed on July 10, 1871. Here was commenced the survey forming the basis of land tenure in the Western Provinces. (P.T.H. No. 1.)

(F) Fort La Reine. Cairn in Portage la Prairie, to mark the site of the fort built in October, 1738, by La Vérendrye, from which he carried on his explorations. (P.T.H. No. 1.)

(G) Cairn erected in the town of Wawanesa on the banks of the Souris River to commemorate events associated with early fur trading posts and forts built between 1781-1824 from which ran the fur trade routes to the Mandan country and which was headquarters of David Thompson, explorer and geographer from 1797-1798. (P.T.H. No. 2.)

(H) Fort Prince of Wales, Churchill, the most northerly fortress on the American continent; built by the Hudson's Bay Company, 1733 to 1747.

(I) Fort Churchill, opposite Fort Prince of Wales, discovered by the Danish Expedition under Jens Munk in 1619. In 1689 the Hudson's Bay Company built the first Fort Churchill, destroyed by fire, and rebuilt in 1717.

(J) The Barrier. Emissaries of William McDougall, appointed first Lieutenant Governor refused entry to Manitoba at this point 1870. At St. Norbert Village (P.T.H. No. 14.)

(K) Fort Maurepas. On Winnipeg River. Founded by sons of La Vérendrye, 1734.

(L) Fort Ellice on Assiniboine River near junction with Qu'Appelle River. Established by Hudson's Bay Company shortly after 1821.

(M) Brandon House, old Hudson's Bay trading post.

(N) Pilot Mound, site of mounds of the prehistoric mound builders on eastern slope of Pilot Mound. (P.T.H. No. 3.)

(O) Prehistoric mounds in sections 10, 15 and 21, township 2, range 27 west. (P.T.H. No. 22.)

(P) The Narrows. The name Manitoba is derived from the Cree words Manitou, meaning "The Great Spirit" and Wapah or Wah-paw, meaning "Narrow Waters", which names were applied by the Indians to "The Narrows" on stormy days, a sound, which they believed to be the voice of the spirit, is made by the waves dashing pebbles against the beach at "Manitoba's" Island in the strait.

(Q) Roseau Route. The war road of the Sioux leading to the Lake of the Woods. The earliest route to the West. First used in 1733 by the French. LaJemmeray, in 1736, was buried near the mouth of the Roseau. (P.T.H. No. 14.)

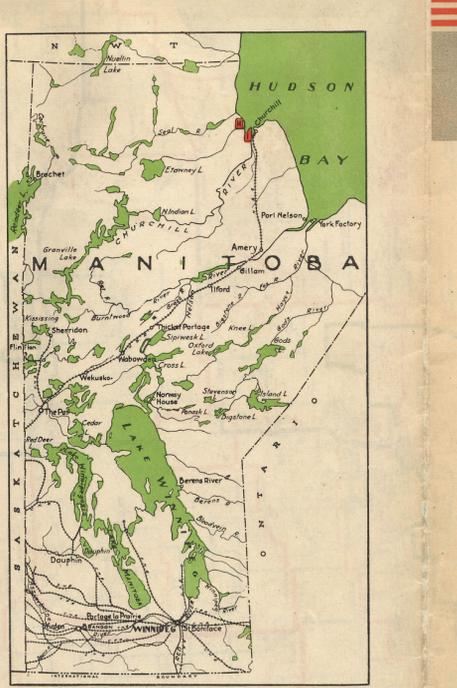
(R) Old West Fort Fur Company's trading post of Fort Montaigne de la Bosse. (P.T.H. No. 1.)

(S) Cairn in International Peace Garden, dedicated July 14, 1932.


(T) Monument to commemorate the Sieur de LaVérendrye that heroic explorer, who in 1738, was the first known white man to discover the territory comprising the present Southern Manitoba, in La Vérendrye Park, The Pas, St. Boniface.

(U) Norway House. Hudson's Bay Company Post, constructed in 1826.

(V) The Pas. Cairn in Devon Park, in memory of Henry Kelsey, Hudson's Bay Company fur trader and explorer, 1691.



Map of Manitoba showing major cities, towns, and villages.



Map of Manitoba showing major cities, towns, and villages.

DISTANCES FROM WINNIPEG TO IMPORTANT CANADIAN AND UNITED STATES CENTRES

City/Town	Miles	City/Town	Miles
Albany, N.Y.	1670	Memphis, Tenn.	1513
Atlanta, Ga.	1637	Albany, N.Y.	1670
Baltimore, Md.	1802	New Orleans, La.	1539
Banff, Alta.	1008	New York, N.Y.	1800
Benidj, Minn.	254	North Bay, Ont.	1137
Billings, Mont.	908	Baltimore, Md.	1802
Birmingham, Ala.	1767	Chicago, Ill.	925
Bismarck, N.D.	427	Cincinnati, Ohio	1182
Boston, Mass.	1840	Cleveland, Ohio	1277
Broadway, Sask.	301	Crookston, Minn.	164
Butte, Mont.	1167	Cranbrook, B.C.	1012
Calgary, Alta.	923	Dallas, Texas	1426
Cheyenne, Wyo.	1049	Denver, Colo.	1132
Chicago, Ill.	925	Des Moines, Ia.	758
Cincinnati, Ohio	1182	Detroit, Mich.	1110
Cleveland, Ohio	1277	Detroit Lakes, Minn.	255
Crookston, Minn.	164	Dryden, Ont.	450
Cranbrook, B.C.	1012	Duluth, Minn.	404
Dallas, Texas	1426	Edmonton, Alta.	950
Denver, Colo.	1132	El Paso, Texas	2050
Des Moines, Ia.	758	Fargo, N.D.	227
Detroit, Mich.	1110	Fort Worth, Texas	1435
Detroit Lakes, Minn.	255	Fort Frances, Ont.	290
Dryden, Ont.	450	Fort William, Ont.	450
Duluth, Minn.	404	Galveston, Texas	1740
Edmonton, Alta.	950	Glacier Park, Mont.	986
El Paso, Texas	2050	Golden, B.C.	1100
Fargo, N.D.	227	Grand Forks, N.D.	141
Fort Worth, Texas	1435	Grand Haven, Mich.	947
Fort Frances, Ont.	290	Helena, Mont.	1165
Fort William, Ont.	450	Hibbing, Minn.	965
Galveston, Texas	1740	Houston, Texas	1695
Glacier Park, Mont.	986	Ignace, Ont.	300
Golden, B.C.	1100	Indianapolis, Ind.	1090
Grand Forks, N.D.	141	Indian Head, Sask.	52
Grand Haven, Mich.	947	International Falls, Minn.	312
Helena, Mont.	1165	Ironwood, Mich.	511
Hibbing, Minn.	965	Jacksonville, Fla.	1989
Houston, Texas	1695	Jasper, Alta.	1180
Ignace, Ont.	300	Kansas City, Mo.	933
Indianapolis, Ind.	1090	Kelowna, B.C.	1490
Indian Head, Sask.	52	Kenora, Ont.	145
International Falls, Minn.	312	Lake Benton, Minn.	466
Ironwood, Mich.	511	Lake Louise, Alta.	1045
Jacksonville, Fla.	1989	Laredo, Texas	1855
Jasper, Alta.	1180	Leithridge, Alta.	837
Kansas City, Mo.	933	Los Angeles, Cal.	2215
Kelowna, B.C.	1490	Ludington, Mich.	867
Kenora, Ont.	145	Madison, Wis.	870
Lake Benton, Minn.	466	Madison, Wis.	870
Lake Louise, Alta.	1045	Mantowoc, Wis.	802
Laredo, Texas	1855	Maple Creek, Sask.	967
Leithridge, Alta.	837	Marquette, Mich.	668
Los Angeles, Cal.	2215	Medicine Hat, Alta.	728
Ludington, Mich.	867	Medicine Hat, Alta.	728
Madison, Wis.	870	Medicine Hat, Alta.	728
Madison, Wis.	870	Medicine Hat, Alta.	728
Mantowoc, Wis.	802	Medicine Hat, Alta.	728
Maple Creek, Sask.	967	Medicine Hat, Alta.	728
Marquette, Mich.	668	Medicine Hat, Alta.	728
Medicine Hat, Alta.	728	Medicine Hat, Alta.	728

City/Town	Miles	City/Town	Miles
Albany, N.Y.	1670	Memphis, Tenn.	1513
Atlanta, Ga.	1637	Albany, N.Y.	1670
Baltimore, Md.	1802	New Orleans, La.	1539
Banff, Alta.	1008	New York, N.Y.	1800
Benidj, Minn.	254	North Bay, Ont.	1137
Billings, Mont.	908	Baltimore, Md.	1802
Birmingham, Ala.	1767	Chicago, Ill.	925
Bismarck, N.D.	427	Cincinnati, Ohio	1182
Boston, Mass.	1840	Cleveland, Ohio	1277
Broadway, Sask.	301	Crookston, Minn.	164
Butte, Mont.	1167	Cranbrook, B.C.	1012
Calgary, Alta.	923	Dallas, Texas	1426
Cheyenne, Wyo.	1049	Denver, Colo.	1132
Chicago, Ill.	925	Des Moines, Ia.	758
Cincinnati, Ohio	1182	Detroit, Mich.	1110
Cleveland, Ohio	1277	Detroit Lakes, Minn.	255
Crookston, Minn.	164	Dryden, Ont.	450
Cranbrook, B.C.	1012	Duluth, Minn.	404
Dallas, Texas	1426	Edmonton, Alta.	950
Denver, Colo.	1132	El Paso, Texas	2050
Des Moines, Ia.	758	Fargo, N.D.	227
Detroit, Mich.	1110	Fort Worth, Texas	1435
Detroit Lakes, Minn.	255	Fort Frances, Ont.	290
Dryden, Ont.	450	Fort William, Ont.	450
Duluth, Minn.	404	Galveston, Texas	1740
Edmonton, Alta.	950	Glacier Park, Mont.	986
El Paso, Texas	2050	Golden, B.C.	1100
Fargo, N.D.	227	Grand Forks, N.D.	141
Fort Worth, Texas	1435	Grand Haven, Mich.	947
Fort Frances, Ont.	290	Helena, Mont.	1165
Fort William, Ont.	450	Hibbing, Minn.	965
Galveston, Texas	1740	Houston, Texas	1695
Glacier Park, Mont.	986	Ignace, Ont.	300
Golden, B.C.	1100	Indianapolis, Ind.	1090
Grand Forks, N.D.	141	Indian Head, Sask.	52
Grand Haven, Mich.	947	International Falls, Minn.	312
Helena, Mont.	1165	Ironwood, Mich.	511
Hibbing, Minn.	965	Jacksonville, Fla.	1989
Houston, Texas	1695	Jasper, Alta.	1180
Ignace, Ont.	300	Kansas City, Mo.	933
Indianapolis, Ind.	1090	Kelowna, B.C.	1490
Indian Head, Sask.	52	Kenora, Ont.	145
International Falls, Minn.	312	Lake Benton, Minn.	466
Ironwood, Mich.	511	Lake Louise, Alta.	1045
Jacksonville, Fla.	1989	Laredo, Texas	1855
Jasper, Alta.	1180	Leithridge, Alta.	837
Kansas City, Mo.	933	Los Angeles, Cal.	2215
Kelowna, B.C.	1490	Ludington, Mich.	867
Kenora, Ont.	145	Madison, Wis.	870
Lake Benton, Minn.	466	Madison, Wis.	870
Lake Louise, Alta.	1045	Mantowoc, Wis.	802
Laredo, Texas	1855	Maple Creek, Sask.	967
Leithridge, Alta.	837	Marquette, Mich.	668
Los Angeles, Cal.	2215	Medicine Hat, Alta.	728
Ludington, Mich.	867	Medicine Hat, Alta.	728
Madison, Wis.	870	Medicine Hat, Alta.	728
Madison, Wis.	870	Medicine Hat, Alta.	728
Mantowoc, Wis.	802	Medicine Hat, Alta.	728
Maple Creek, Sask.	967	Medicine Hat, Alta.	728
Marquette, Mich.	668	Medicine Hat, Alta.	728
Medicine Hat, Alta.	728	Medicine Hat, Alta.	728

Manitoba

OFFICIAL
GOVERNMENT
ROAD MAP
1941-1942

PUBLISHED BY
DEPARTMENT OF PUBLIC WORKS
PROVINCE OF MANITOBA

HON. ERRICK F. WILLIS, MINISTER

M. A. LYONS T. T. WILSON
COMMISSIONER CHIEF ENGINEER

Index of Cities, Towns and Villages

City/Town	Miles	City/Town	Miles
Alexander	3 B	Douglas	3 C
Alonsa	5 D	Dropmore	5 A
Almondt	7 C	Duck River	7 C
Alonsa	1 F	Dufrose	2 G
Amaranth	4 D	Duroit	2 G
Amerville	4 B	Ennals	2 G
Arborg	5 F	Dunrea	2 C
Arden	5 F	Durban	2 C
Arzay	4 F	Arnes	3 G
Arnaud	2 F	Arrow River	3 B
Arnes	3 G	Ashern	5 E
Arrow River	3 B	Eden	3 D
Ashern	5 E	Eden	3 D
Ashton	5 E	Eden	3 D
Aubigny	2 F	Edin	3 E
Austin	3 D	Edin	3 E
Badger	1 H	Edin	3 E
Bagot	3 E	Edin	3 E
Baldur	2 D	Edin	3 E
Balmoral	3 F	Edin	3 E
Basewood	4 C	Edin	3 E
Basoonia	4 C	Edin	3 E
Beauséjour	3 G	Edin	3 E
Bellevue	2 D	Edin	3 E
Belmont	2 D	Edin	3 E
Benito	7 A	Edin	3 E
Beulah	4 B	Edin</	